

Site Allocations and Development Management Policies *POLICIES MAP*



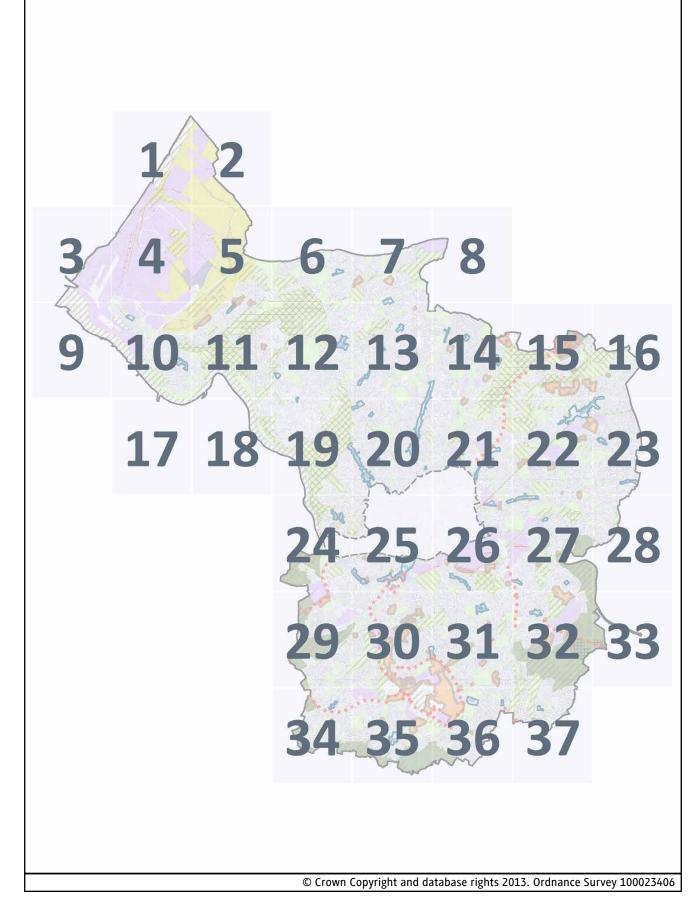


March 2013 Publication Version

Policies Map Index

Site Allocations and **Development Management Policies** *Publication Version March 2013*

Policies Map Index





Policies Map Key

Sites Allocated for Development



Site reference

Safeguarded Transport Links



••••• BCS10, DM24

Safeguarded Park and Ride Sites



BCS10, DM24

Rail Infrastructure



BCS10, DM24

Principal Industrial and Warehousing Areas

BCS8, DM13

Centres



Primary Shopping Areas

BCS7, DM8

Secondary Shopping Frontages



Sites of Nature Conservation Interest



BCS9, DM19

Regionally Important Geological Sites



BCS9, DM20

Local Historic Parks and Gardens BCS22, DM31

Green Belt



Important Open Space

BCS9, DM17

Avonmouth and Kingsweston Levels DM18

Sewage Works Expansion

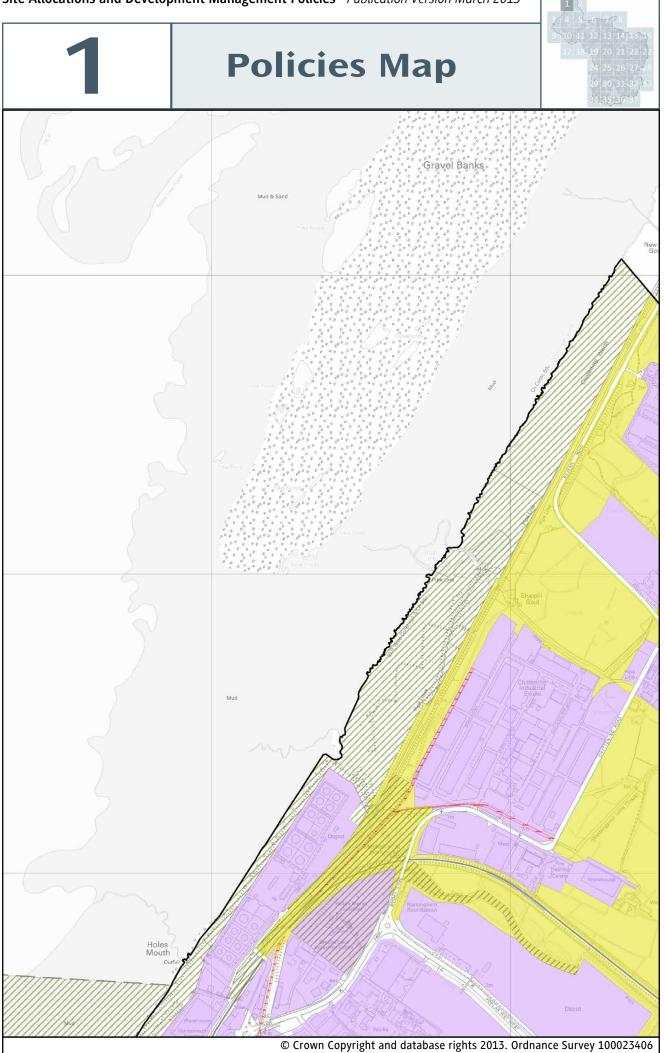
DM39

Minerals Safeguarding Areas DM38

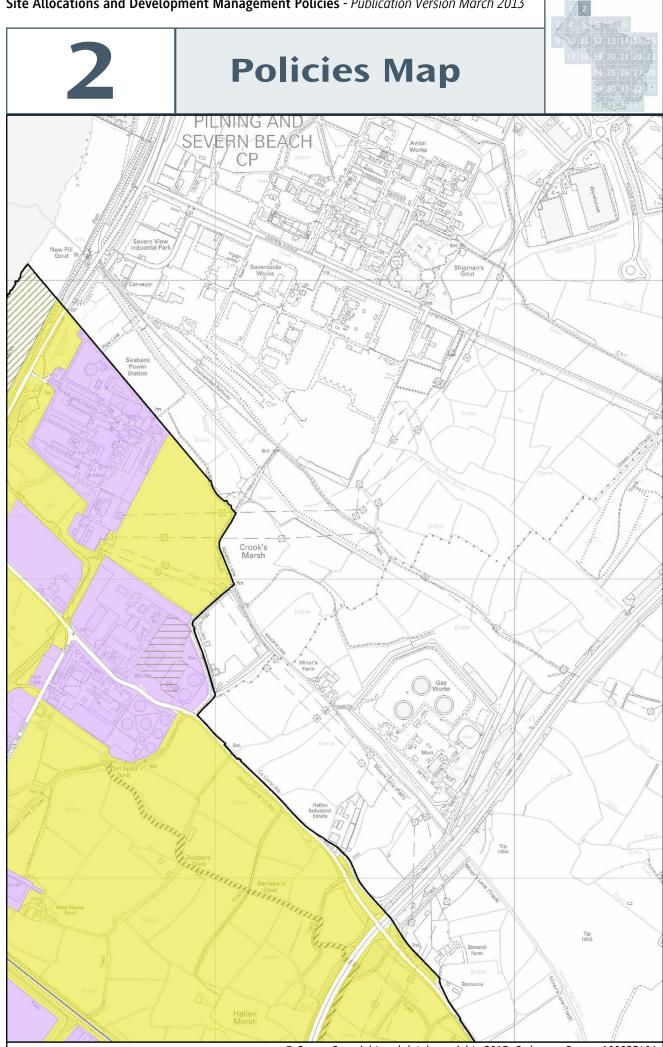
Enterprise Zone

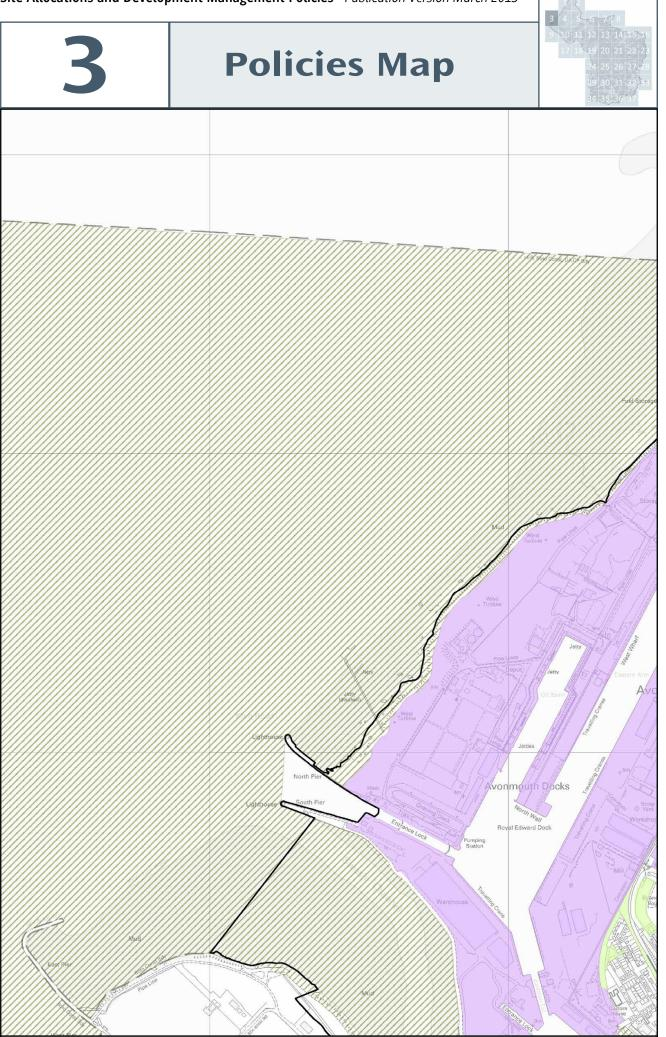


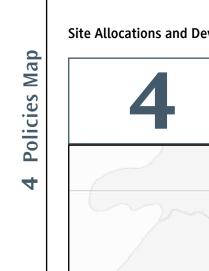




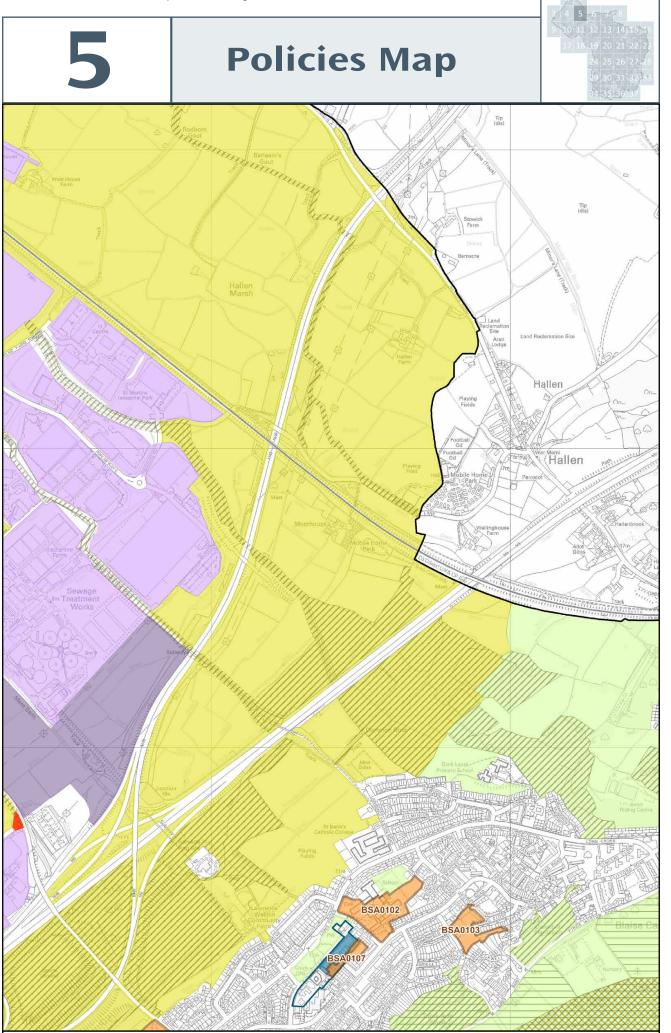
2 Policies Map

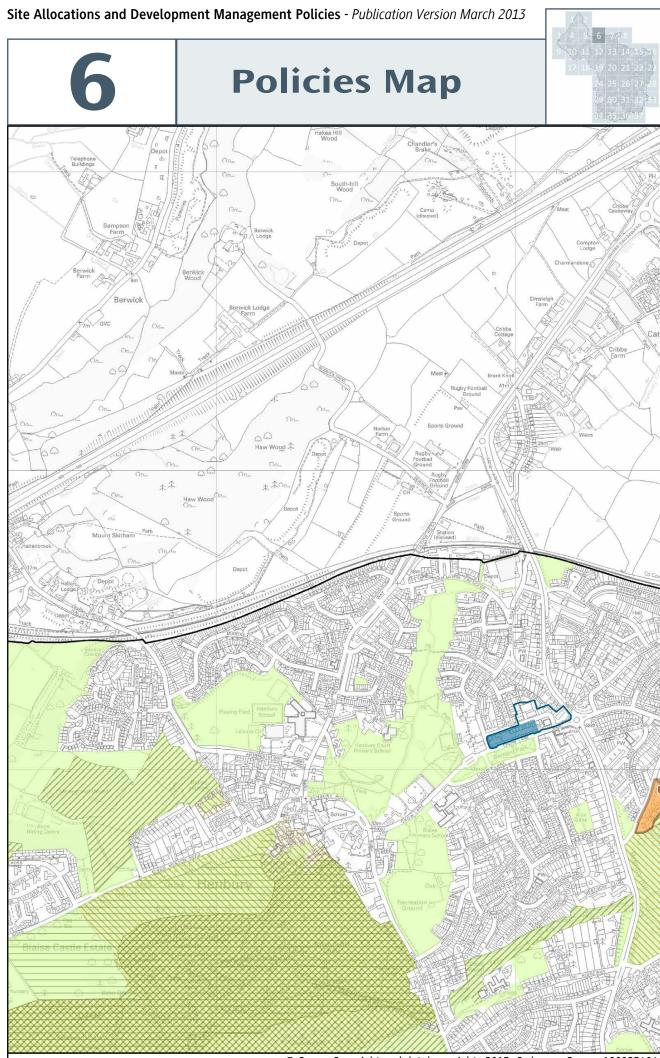


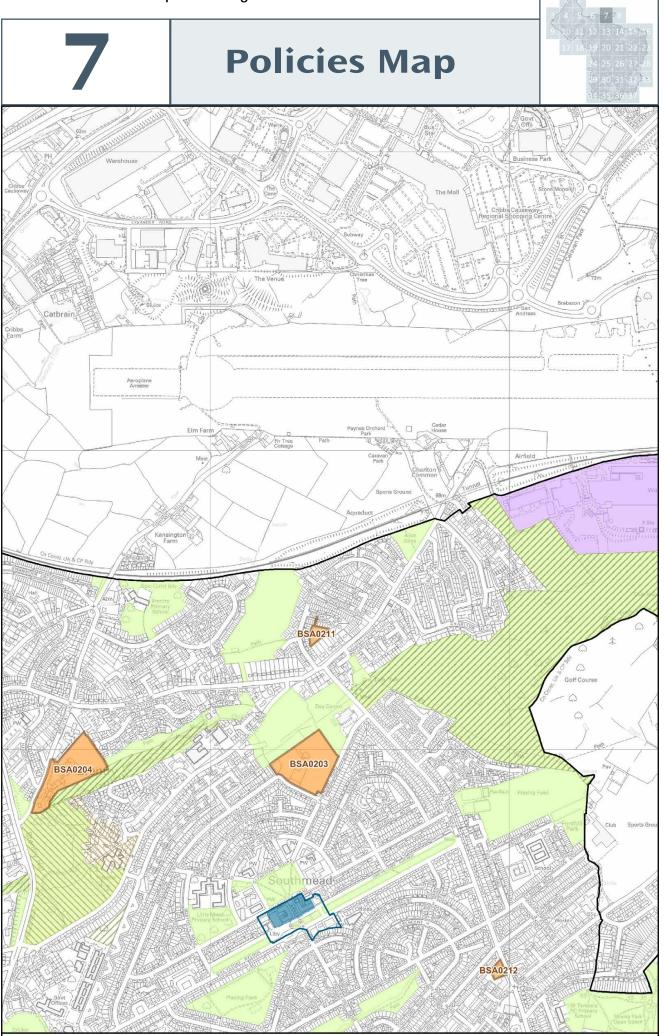


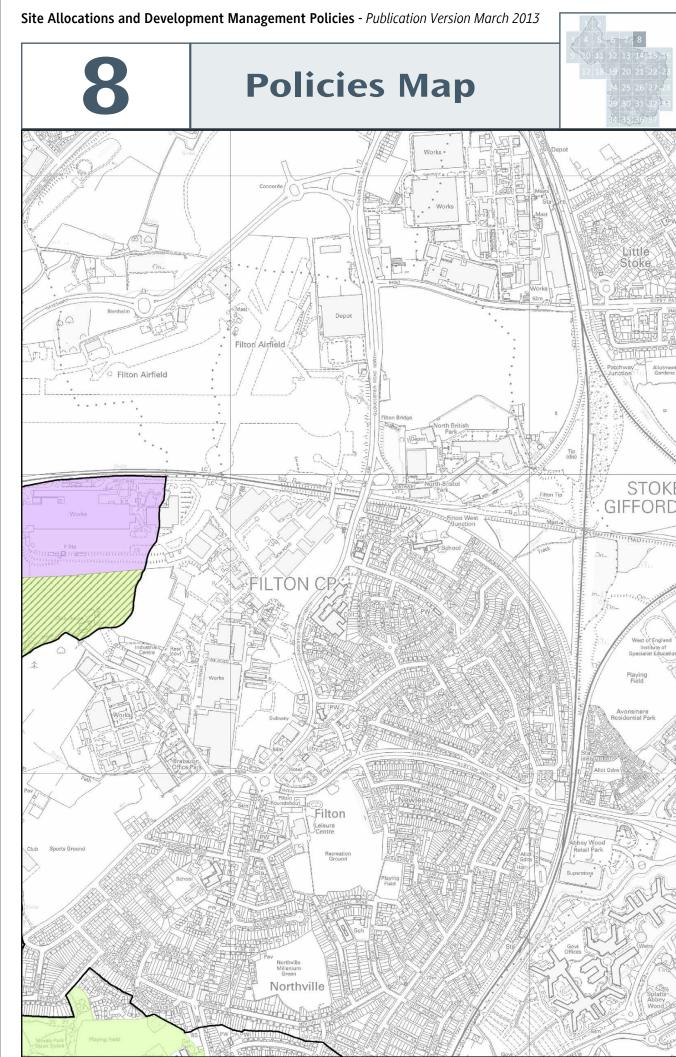


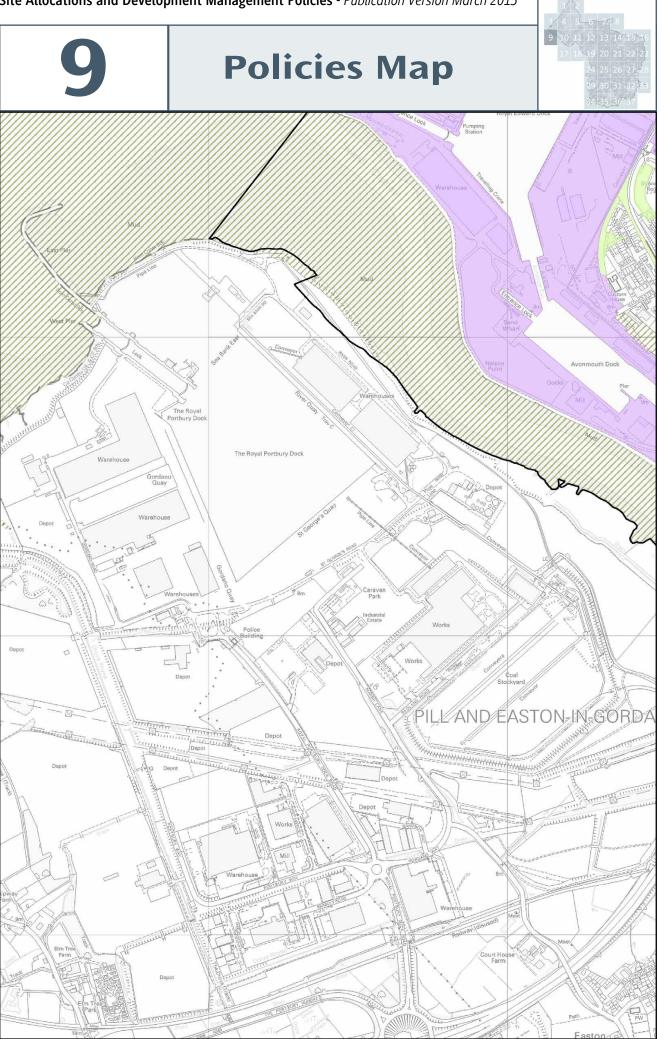
Policies Map Holes Mouth © Crown Copyright and database rights 2013. Ordnance Survey 100023406

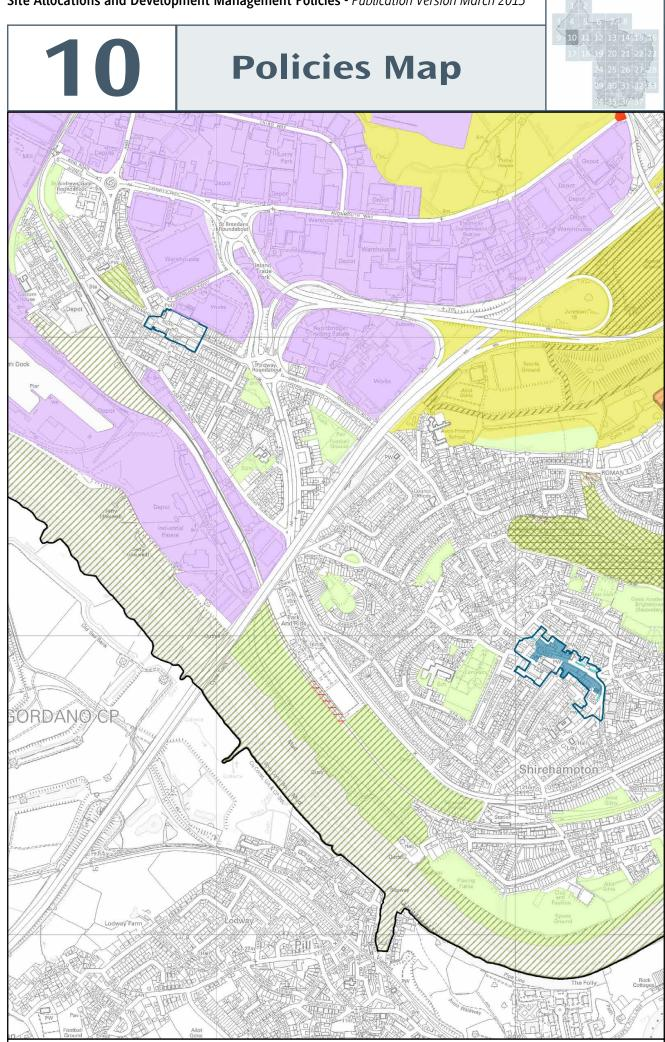




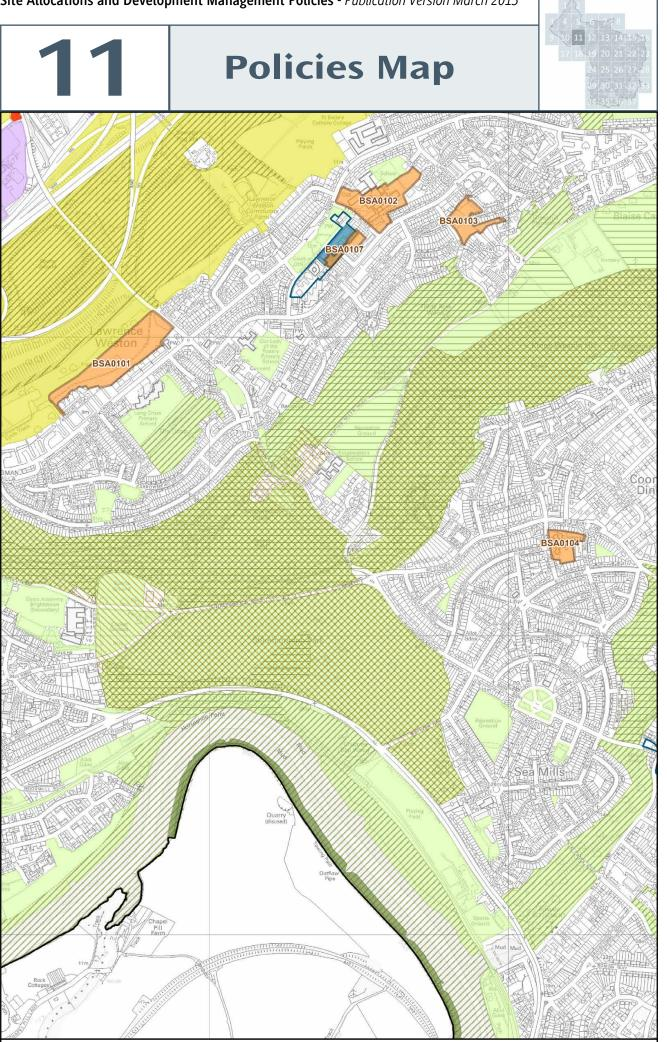


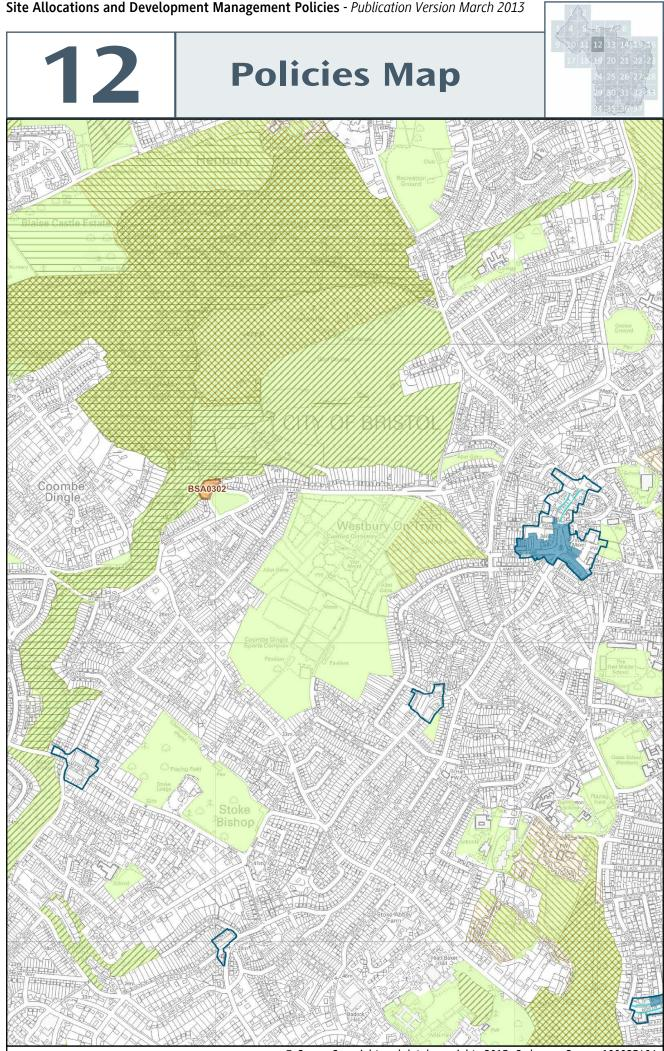


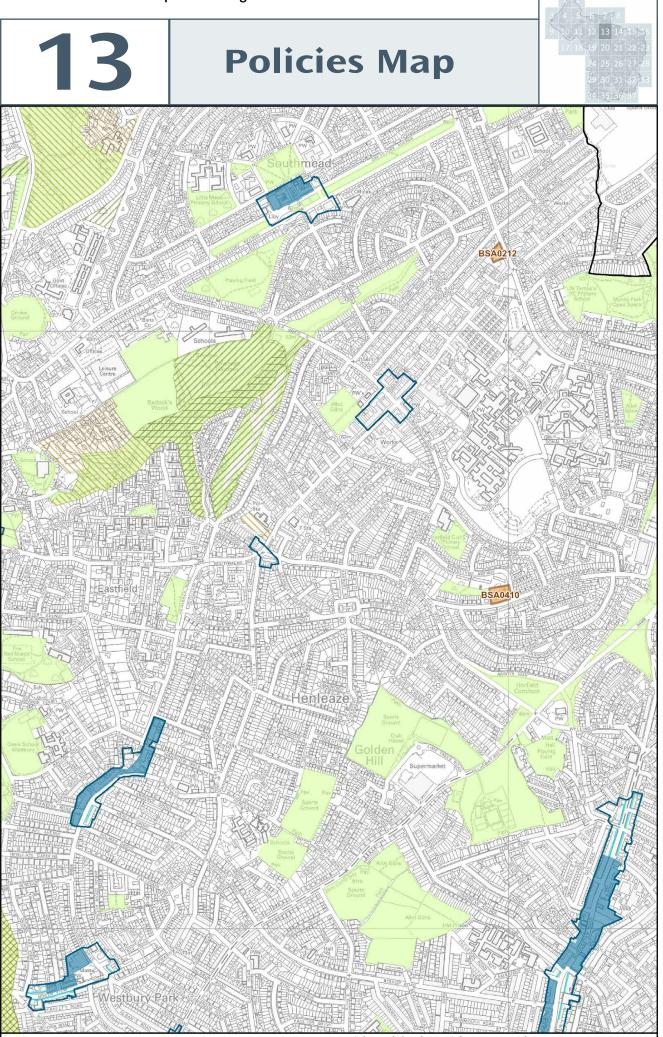




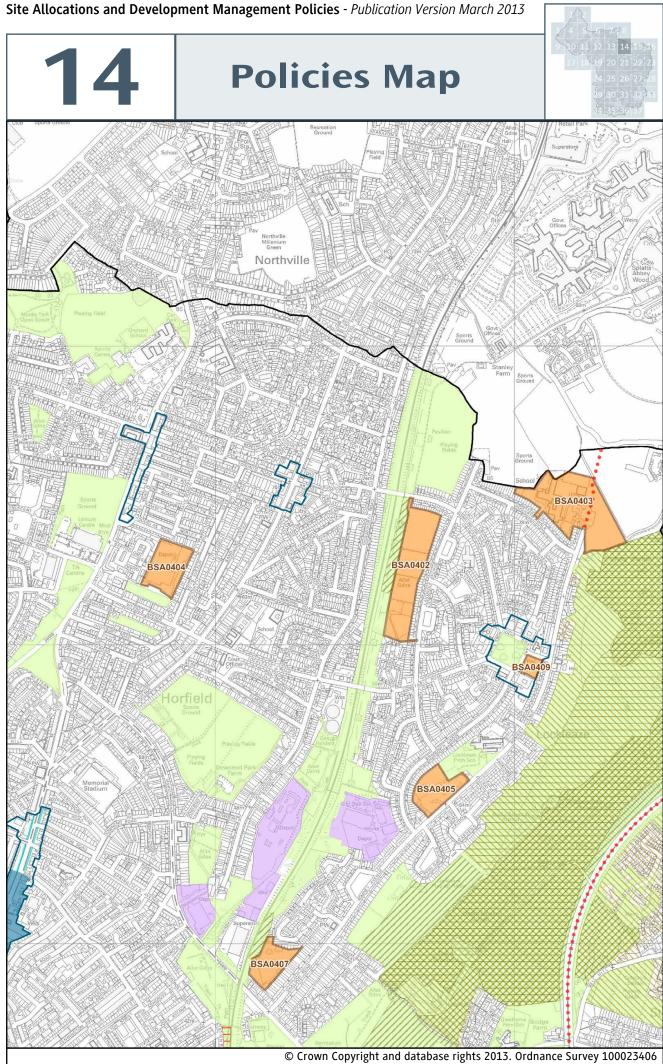
 $\ensuremath{\mathbb{C}}$ Crown Copyright and database rights 2013. Ordnance Survey 100023406

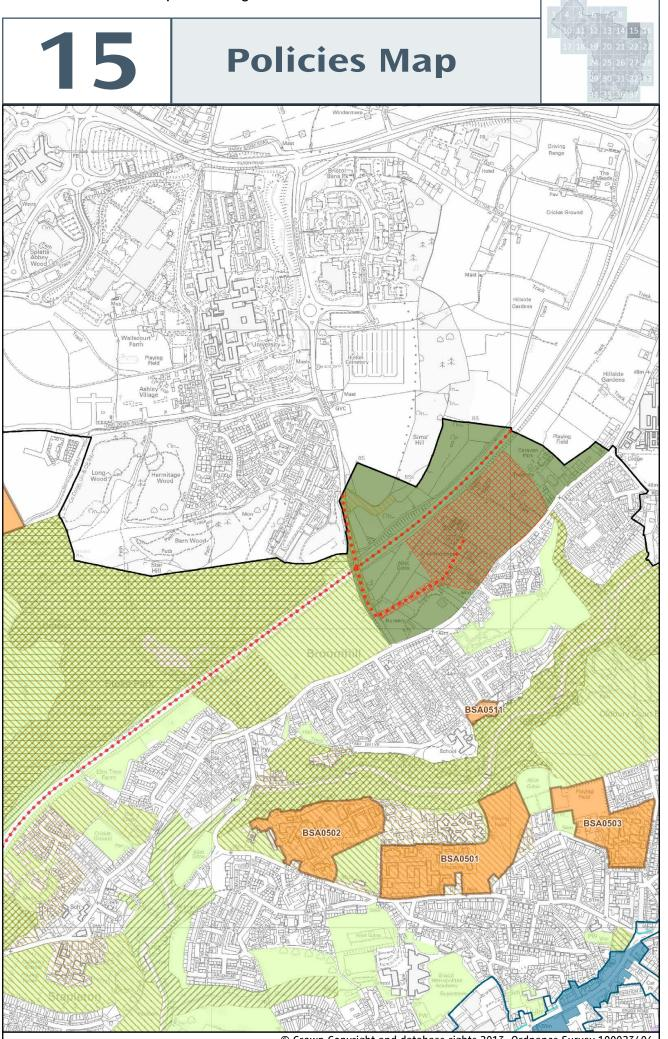


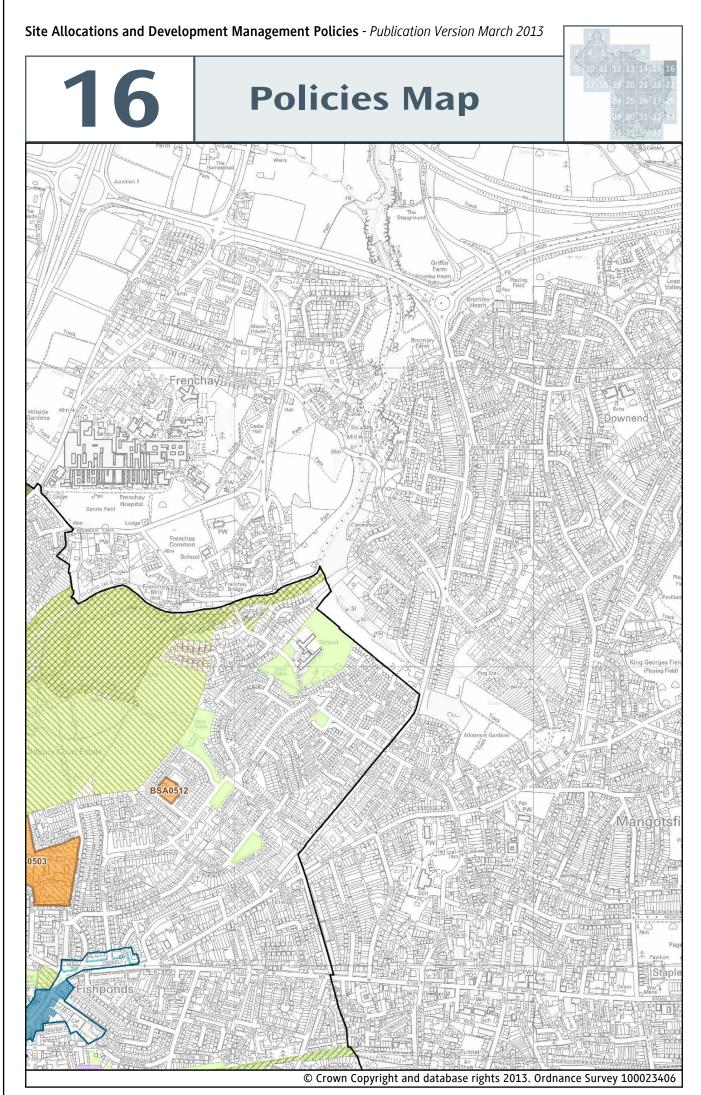


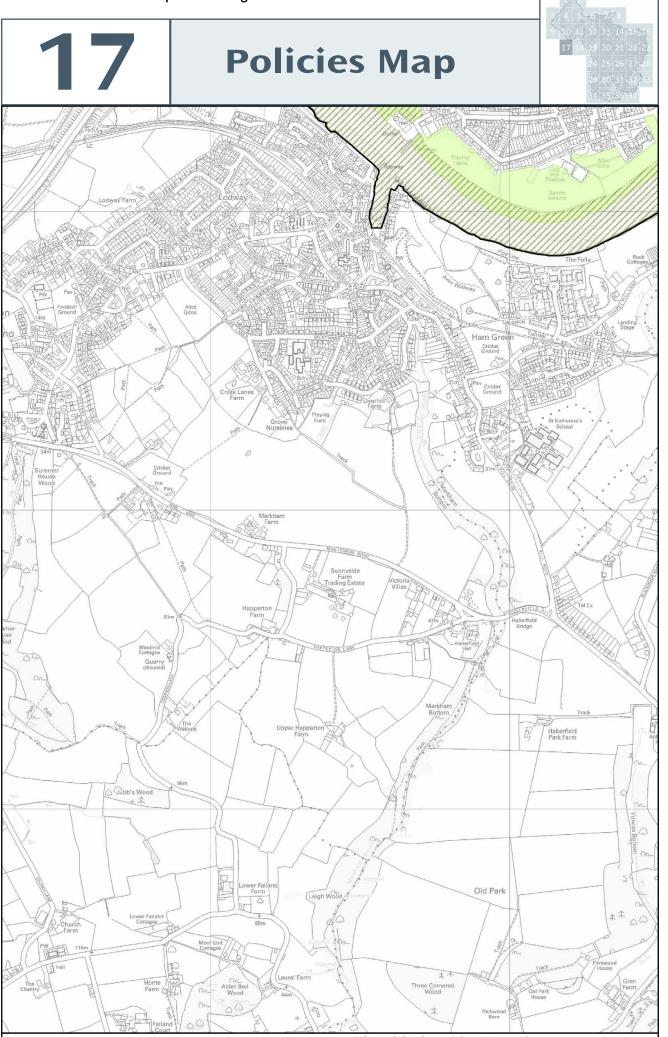


© Crown Copyright and database rights 2013. Ordnance Survey 100023406

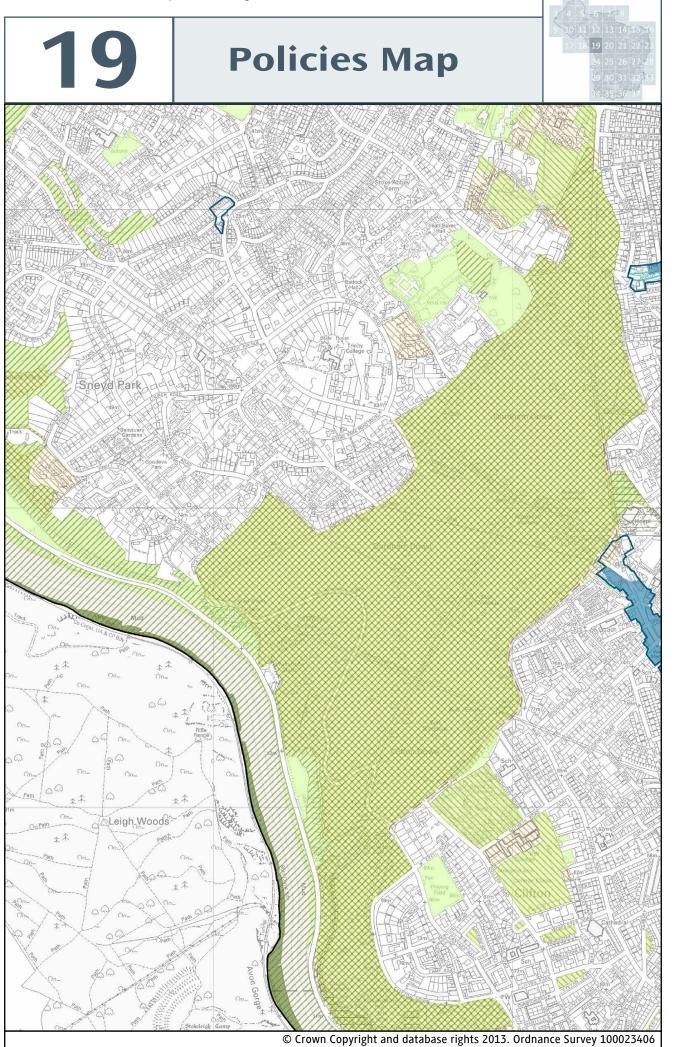












19 Policies Map

