

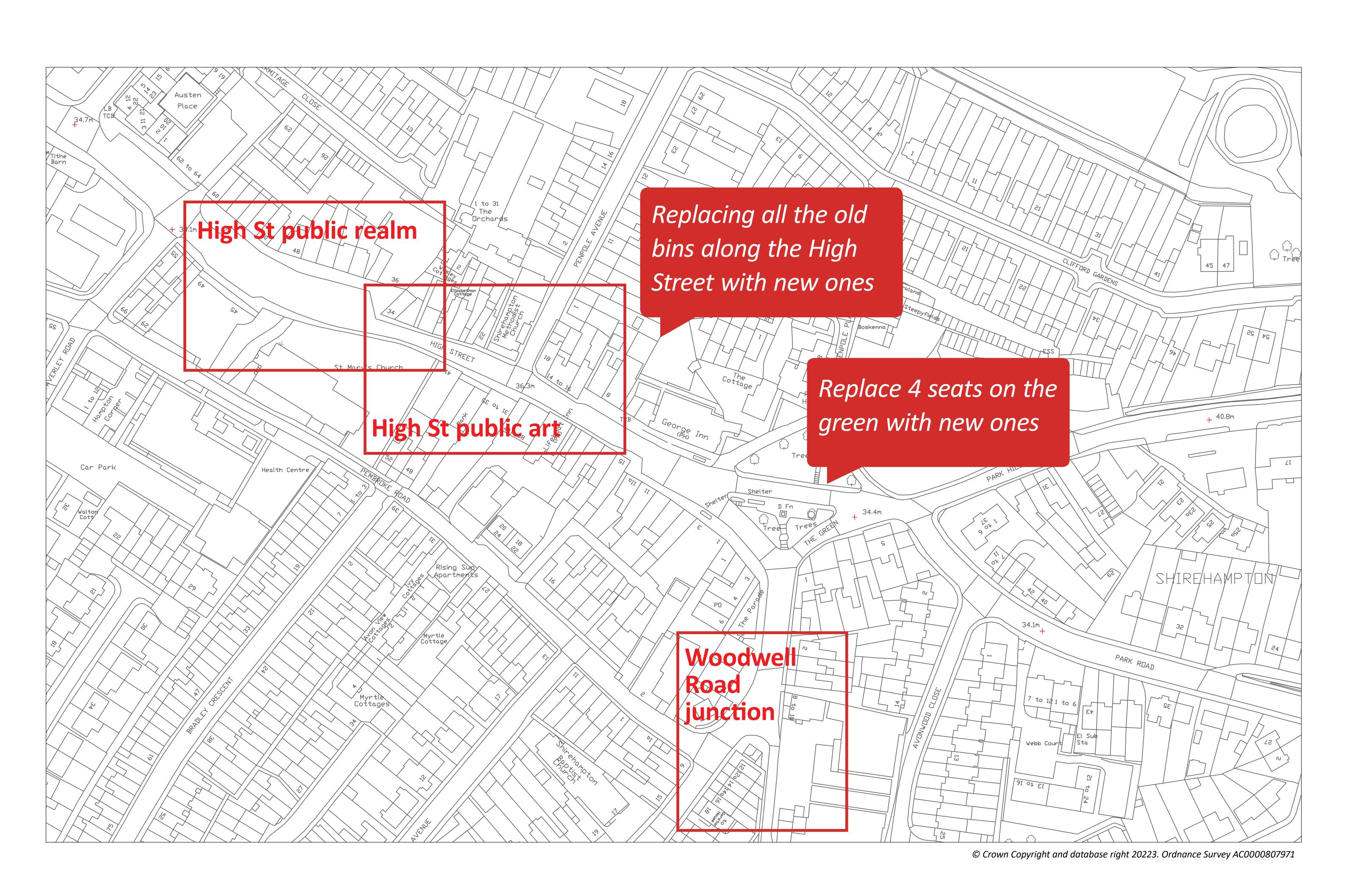






Shirehampton

Location Plan




All the pictures are examples from other places, just to give a bit of an idea of how things might look



New trees will be planted where it is possible, shown on the other plans. These will be large enough to deter vandalism



New seats will replace the old, tired ones on the green. Similar style to what is shown here



The old dilapidated along the High Street will be replaced with new black and gold heritage bins similar to the one shown









Shirehampton

Station Road / Woodwell Road Junction new public realm




© Crown Copyright and database right 20223. Ordnance Survey AC0000807971

All the pictures are examples from other places, just to give a bit of an idea of how things might look



Large new buildouts, where the hatch currently is, will create a mini square at the junction of Woodwell Road



The mini square will include high quality paving, a new tree, seating and bin and make Woodwell Rd easier to cross



A colourful new planting bed will be created on the new buildout, creating separation from the road and attract pollinators



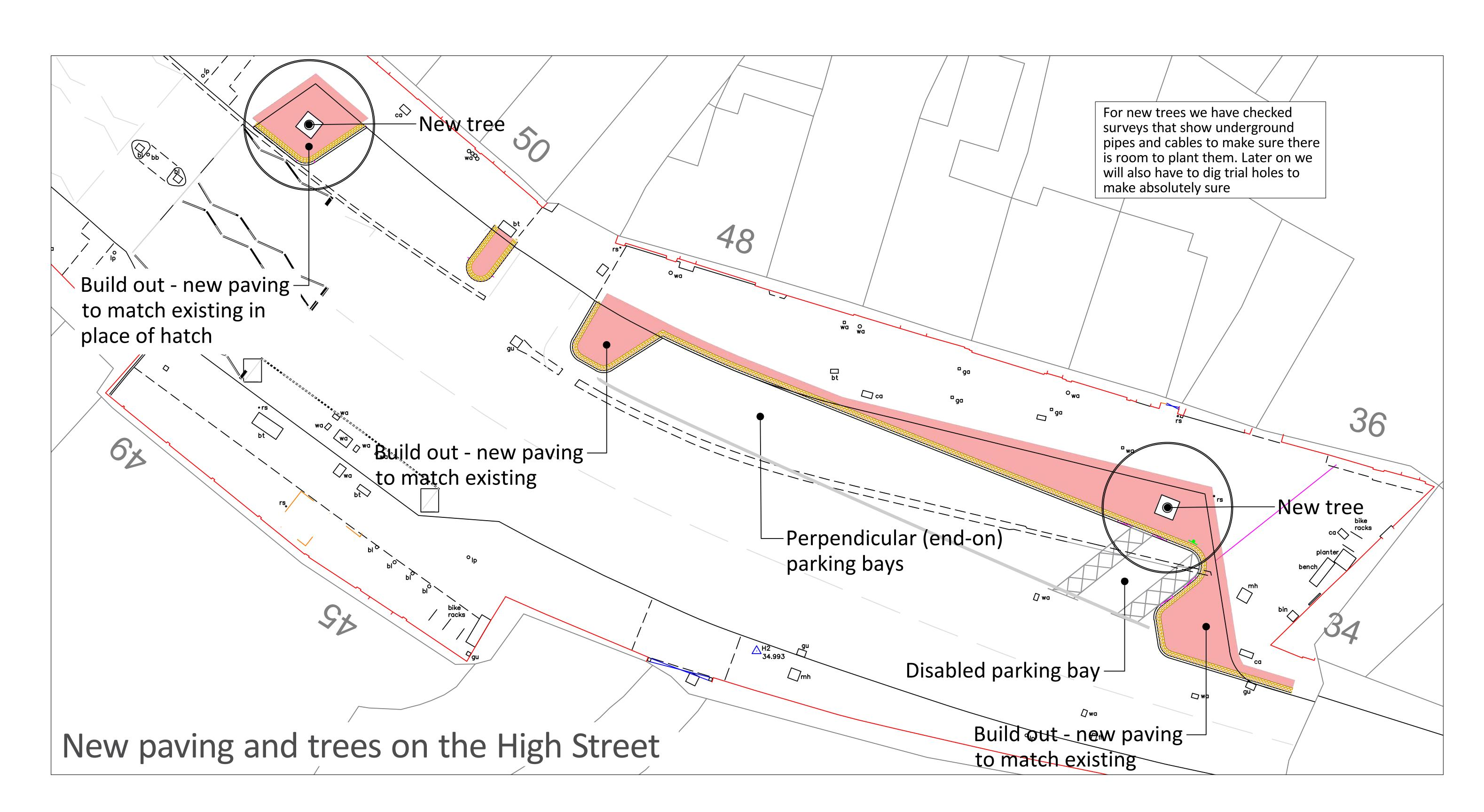






Shirehampton

New paving and trees and public art on the High Street





© Crown Copyright and database right 20223. Ordnance Survey AC0000807971